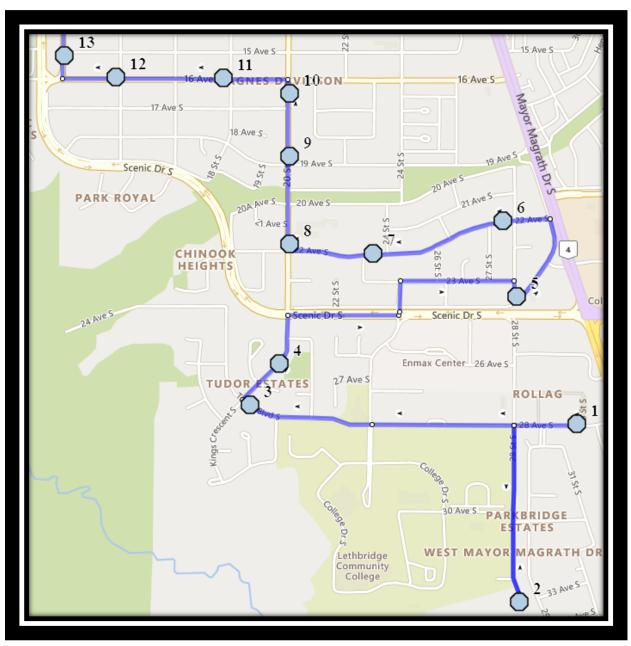
REVISED: March 3<sup>rd</sup>, 2023 EFFECTIVE: March 8<sup>th</sup>, 2023

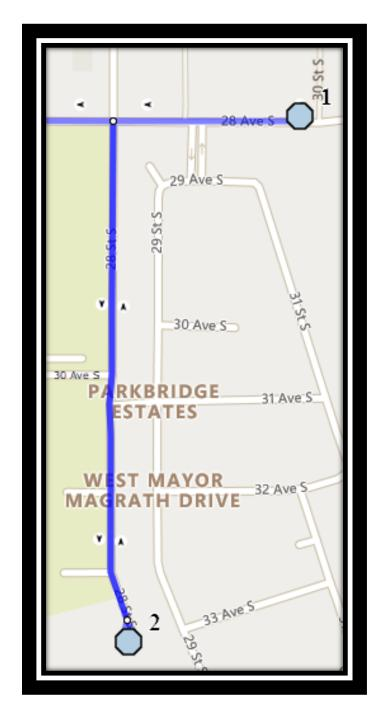




#### **PM Route Same Direction as AM**

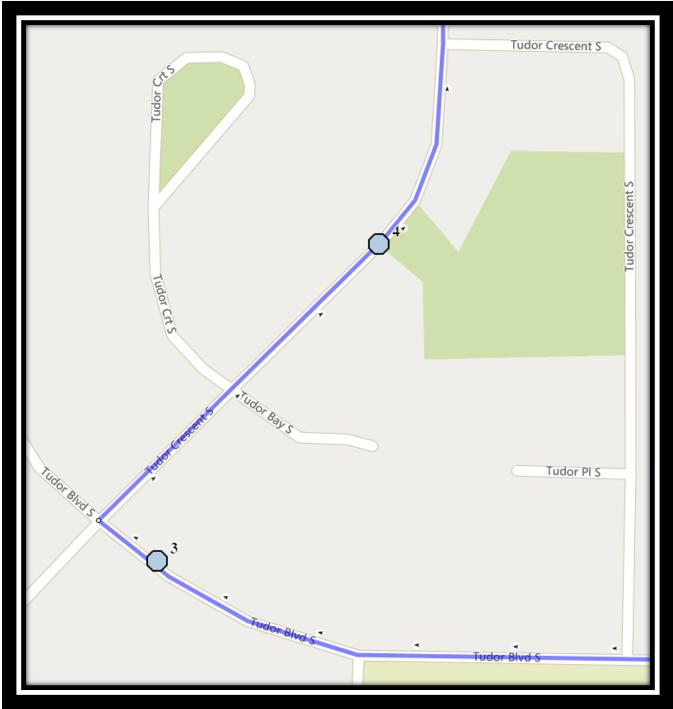
REVISED: March 3<sup>rd</sup>, 2023 EFFECTIVE: March 8<sup>th</sup>, 2023





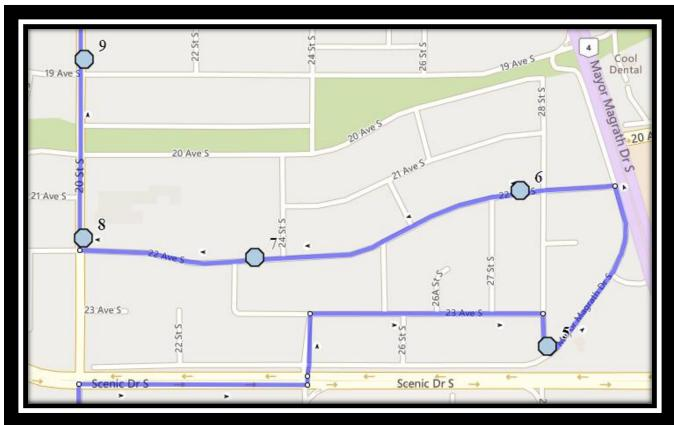
REVISED: March 3<sup>rd</sup>, 2023 EFFECTIVE: March 8<sup>th</sup>, 2023

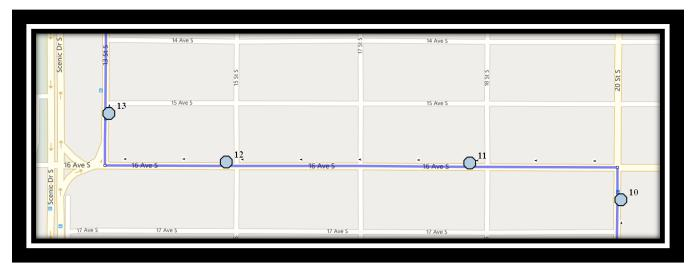




REVISED: March 3<sup>rd</sup>, 2023 EFFECTIVE: March 8<sup>th</sup>, 2023

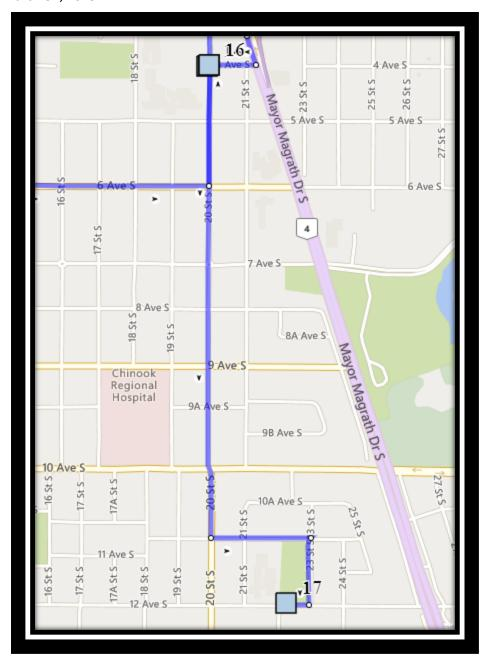






REVISED: March 3<sup>rd</sup>, 2023 EFFECTIVE: March 8<sup>th</sup>, 2023





#### PM Route - Same direction as AM

REVISED: March 3<sup>rd</sup>, 2023 EFFECTIVE: March 8<sup>th</sup>, 2023



### Monday – Friday

- #1 7:22 AM 28 Ave South Westbound -east of 30 St S
- #2 7:24 AM 28 Street South Southbound south of 33 Ave at fire hydrant
- #3 7:28 AM Tudor Blvd South Westbound east of Kings Cres at the driveway
- #4 7:29 AM Tudor Crescent South Northbound north of Tudor Bay S at walkway
- #5 7:31 AM 28 Street South Northbound north of intersection beside trees
- #6 7:32 AM 22 Ave South Eastbound west of 28 St S at lamp post
- #7 7:33 AM 22 Ave South Westbound west of 24 St S at alley
- #8 7:34 AM 20 Street South Northbound north of 22 Ave S at intersection
- #9 7:35 AM 20 Street South Northbound north of 19 Ave S at intersection
- #10 7:36 AM 20 Street South Northbound -south of 16 Ave S at alley
- #11 7:37 AM 16 Ave South Westbound west of 18 St S at fire hydrant
- #12 7:38 AM 16 Ave South Westbound west of 15 St S at intersection
- #13 7:39 AM 13 Street South Northbound South of 15 Ave at intersection
- #14 7:45 AM Ecole St. Marys
- #15 7:45 AM St. Francis Junior High
- #16 7:45 AM Catholic Central High School East Campus

REVISED: March 3<sup>rd</sup>, 2023 EFFECTIVE: March 8<sup>th</sup>, 2023



#### Monday - Thursday

#1 - 3:02 PM - St. Francis Junior High

#2 - 3:07 PM - Ecole St. Marys

#3 - 3:12 PM - Catholic Central High School East Campus

#4 - 3:20 PM - 28 Ave South Westbound -east of 30 St S

#5 - 3:22 PM - 28 Street South Southbound - south of 33 Ave at fire hydrant

#6 - 3:25 PM - Tudor Blvd South Westbound - east of Kings Cres at the driveway

#7 - 3:26 PM - Tudor Crescent South Northbound - north of Tudor Bay S at walkway

#8 - 3:29 PM - 28 Street South Northbound - north of intersection beside trees

#9 - 3:30 PM - 22 Ave South Eastbound - west of 28 St S at lamp post

#10 - 3:31 PM - 22 Ave South Westbound - west of 24 St S at alley

#11 - 3:33 PM - 20 Street South Northbound - north of 22 Ave S at intersection

#12 - 3:35 PM - 20 Street South Northbound - north of 19 Ave S at intersection

#13 - 3:35 PM - 20 Street South Northbound -south of 16 Ave S at alley

#14 - 3:36 PM - 16 Ave South Westbound - west of 18 St S at fire hydrant

#15 - 3:38 PM - 16 Ave South Westbound - west of 15 St S at intersection

#16 - 3:40 PM - 13 Street South Northbound - South of 15 Ave at intersection

REVISED: March 3<sup>rd</sup>, 2023 EFFECTIVE: March 8<sup>th</sup>, 2023

#### **Friday Early Out**

#1 - 12:27 PM - St. Francis Junior High

#2 - 12:32 PM - Ecole St. Marys

#3 - 12:37 PM - Catholic Central High School East Campus

#4 - 12:45 PM - 28 Ave South Westbound -east of 30 St S

#5 - 12:47 PM - 28 Street South Southbound - south of 33 Ave at fire hydrant

#6 - 12:50 PM - Tudor Blvd South Westbound - east of Kings Cres at the driveway

#7 - 12:51 PM - Tudor Crescent South Northbound - north of Tudor Bay S at walkway

#8 - 12:54 PM - 28 Street South Northbound - north of intersection beside trees

#9 - 12:55 PM - 22 Ave South Eastbound - west of 28 St S at lamp post

#10 - 12:56 PM - 22 Ave South Westbound - west of 24 St S at alley

#11 - 12:58 PM - 20 Street South Northbound - north of 22 Ave S at intersection

#12 - 1:00 PM - 20 Street South Northbound - north of 19 Ave S at intersection

#13 - 1:00 PM - 20 Street South Northbound -south of 16 Ave S at alley

#14 - 1:01 PM - 16 Ave South Westbound - west of 18 St S at fire hydrant

#15 - 1:03 PM - 16 Ave South Westbound - west of 15 St S at intersection

#16 - 1:05 PM - 13 Street South Northbound - South of 15 Ave at intersection

